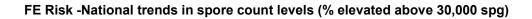


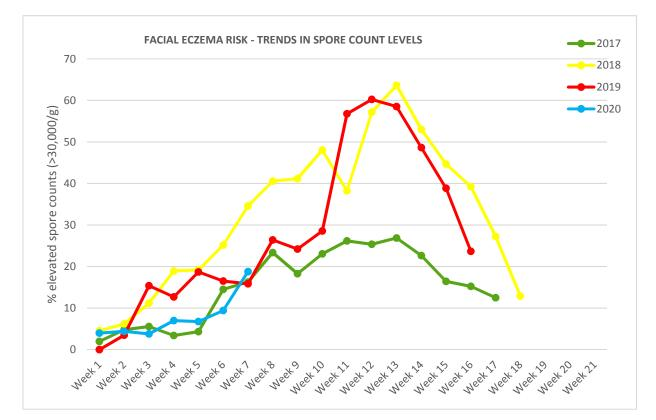


# **Facial Eczema Risk and Incidence Report**

#### Weekly Summary

Week 7 - 27 February 2020





**Data provided by:** Carlyle Vets, Eltham Vet Services, Anexa Vet Services Te Kauwhata & Gordonton, Animal Health Services, Whitianga Vets, Vetora Hamilton, Te Puke Vet Centre, Cambridge Vet Services, Vets North, Kaimai Vets, Veterinary Clinic Morrinsville, West Coast Vets, Tirau Vet Centre, Vetora Reporoa & Rotorua, New Plymouth District Vet Group, Massey University Farm Services, Vetora Te Awamutu, Eastland Vets Wairoa & Gisborne, VetsOne Hastings, Keinzley AgVet Carterton, Franklin Vet Services Paeroa & Kopu & Pukekohe &

**AsureQuality contributors:** Whangarei, Taupo, Morrinsville, Levin / Horowhenua, Pukekohe, Tararua, Hastings





FOR FACIAL ECZEMA PREVEN



**Gribbles Veterinary - local labs, supporting local vets, nationwide.** www.gribblesvets.co.nz • www.Facebook.com/GribblesNZ • 0800 GRIBBLES (0800 474 225)





#### About facial eczema

Facial eczema (FE) affects most ruminants but especially cattle and sheep throughout most North Island regions plus the northern end of the South Island. FE is responsible for serious production losses estimated to be around \$200m annually with affected stock suffering liver and skin damage, which together contribute to ill-thrift, reduced fertility, reduced milk and meat production and, if left unprotected, in worst cases death.

During summer and autumn months warm, humid conditions together with dead litter in pasture support the growth of a fungus (*Pithomyces chartarum*) in pasture. Animals graze toxic pasture and once in the rumen the spores release a mycotoxin sporidesmin, which then enters the blood stream eventually finding its way into the liver. The toxin specifically attacks the cells of the bile duct resulting in the liver being unable to process and excrete waste products and phylloerythrin, a chlorophyll breakdown product. Infected animals display signs of photosensitisation and look distressed. The first signs are often reddening and swelling of skin exposed to the sun (i.e. around the eyes, ears, lips and nose) as well as restlessness, shaking and rubbing of the head and ears, and seeking shade.

#### Prevention of facial eczema

With careful planning and implementing a sound FE management plan, farmers can take control of the risk of facial eczema. Prevention is the only recognised method of avoiding FE. Ensure all staff are aware of the associated risks and dangers of FE but ensure the plan is implemented when spore counts are rising but before clinical signs are identified.

#### Predict risk/ monitor management programme

There are a variety of testing options that can assist determining if animals are at risk or to check that your management programme is working. It is recommended that 10 cows are selected to test for serum zinc and GGT 3-6 weeks after your management programme has started (Facial Eczema – Management for New Zealand dairy herds, Dairy NZ).

#### Essential to start FE control early.

Ideally start prevention with zinc treatment and Fungicidal sprays, two or three weeks before the spore growth danger period for maximum protection.





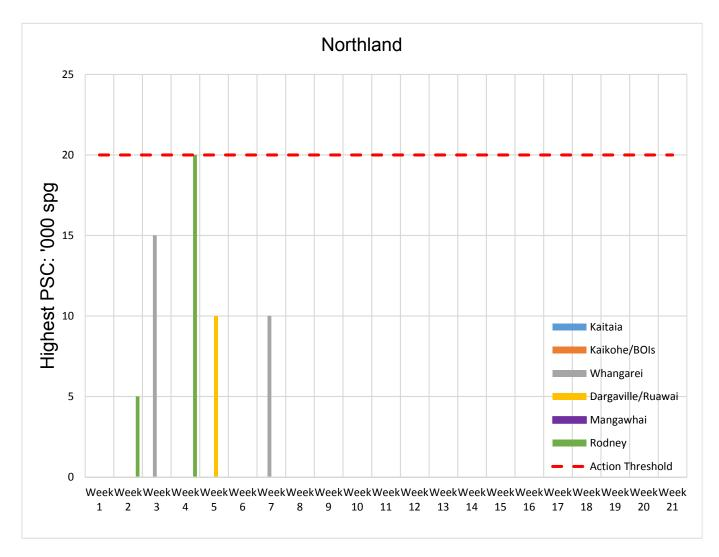








When local pasture spore counts are trending upwards of 20,000 spores/g and weather conditions look favourable for sporulation, monitor your own farm's pasture spore counts week to week and implement facial eczema control and prevention strategies. Data recorded below is the highest count received in each region per week.



For the local weather forecast in your region please go to: http://www.stuff.co.nz/national/weather

Data provided: Kaitaia 0, Kaikohe/BOIs 0, Whangarei 3, Dargaville/Ruawai 0, Mangawhai 1, Rodney 3





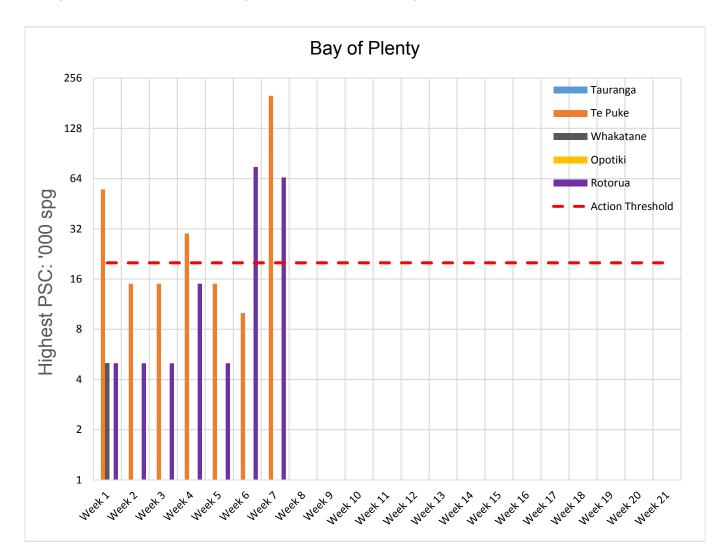






### **Bay of Plenty**

When local pasture spore counts are trending upwards of 20,000 spores/g and weather conditions look favourable for sporulation, monitor your own farm's pasture spore counts week to week and implement facial eczema control and prevention strategies. Data recorded below is the highest count received in each region per week.



For the local weather forecast in your region please go to: http://www.stuff.co.nz/national/weather

Data provided by: Tauranga 0, Te Puke 13, Whakatane 0, Opotiki 0, Rotorua 12

Please note: Due to high spore counts, the y axis has been transformed to a Log2 scale





FOR FACIAL ECZEMA PREVENTION

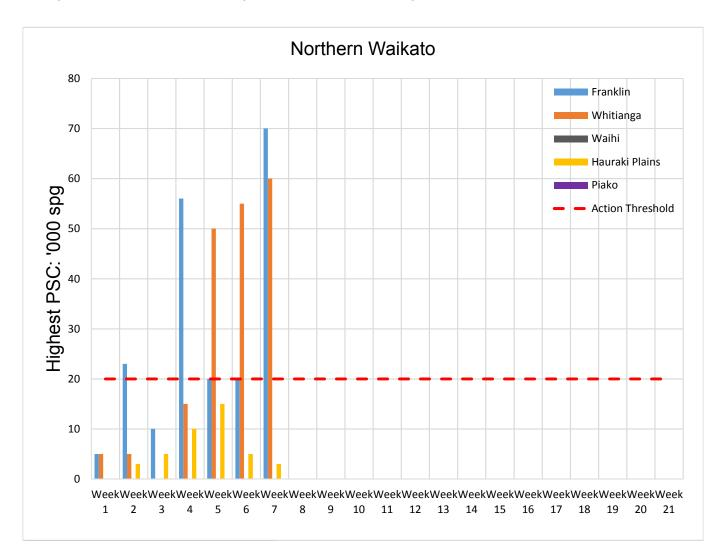






#### Northern Waikato

When local pasture spore counts are trending upwards of 20,000 spores/g and weather conditions look favourable for sporulation, monitor your own farm's pasture spore counts week to week and implement facial eczema control and prevention strategies. Data recorded below is the highest count received in each region per week.



For the local weather forecast in your region please go to: http://www.stuff.co.nz/national/weather

Data provided by: Franklin 16, Whitianga 4, Waihi 0, Hauraki 12, Piako 0







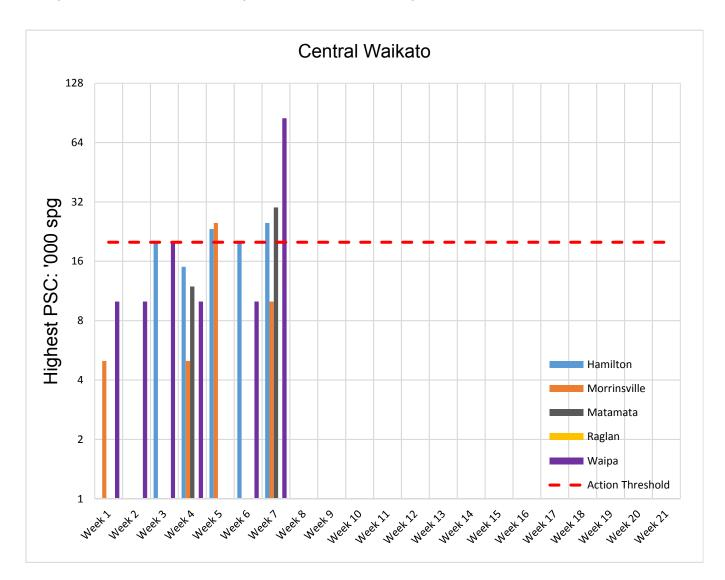






#### **Central Waikato**

When local pasture spore counts are trending upwards of 20,000 spores/g and weather conditions look favourable for sporulation, monitor your own farm's pasture spore counts week to week and implement facial eczema control and prevention strategies. Data recorded below is the highest count received in each region per week.



For the local weather forecast in your region please go to: http://www.stuff.co.nz/national/weather

Data provided by: Hamilton 9, Morrinsville 4, Matamata 5, Raglan 0, Waipa 12







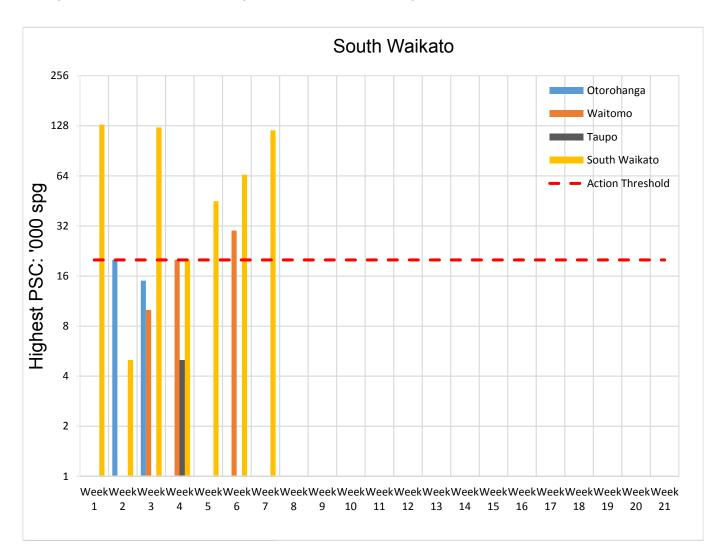






### Southern Waikato

When local pasture spore counts are trending upwards of 20,000 spores/g and weather conditions look favourable for sporulation, monitor your own farm's pasture spore counts week to week and implement facial eczema control and prevention strategies. Data recorded below is the highest count received in each region per week.



For the local weather forecast in your region please go to: http://www.stuff.co.nz/national/weather

Data provided by: Otorohanga 0, Waitomo 0, Taupo 6, South Waikato 8





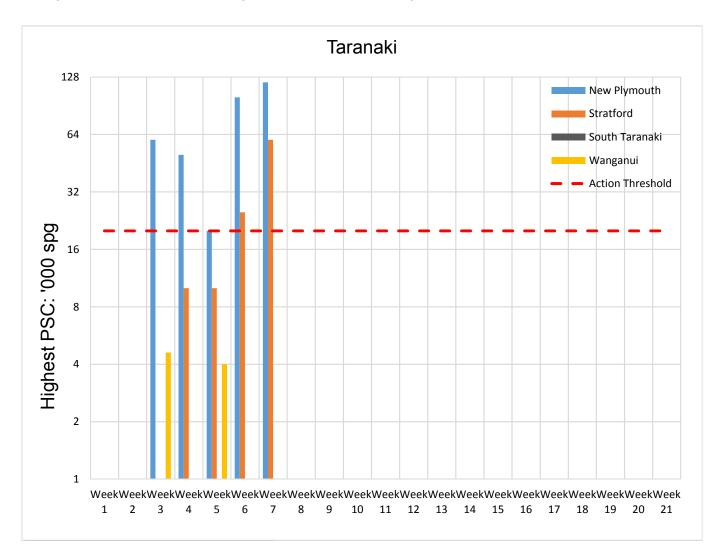






## Taranaki

When local pasture spore counts are trending upwards of 20,000 spores/g and weather conditions look favourable for sporulation, monitor your own farm's pasture spore counts week to week and implement facial eczema control and prevention strategies. Data recorded below is the highest count received in each region per week.



For the local weather forecast in your region please go to: http://www.stuff.co.nz/national/weather

Data provided by: New Plymouth 8, Stratford 8, South Taranaki 0, Wanganui 0







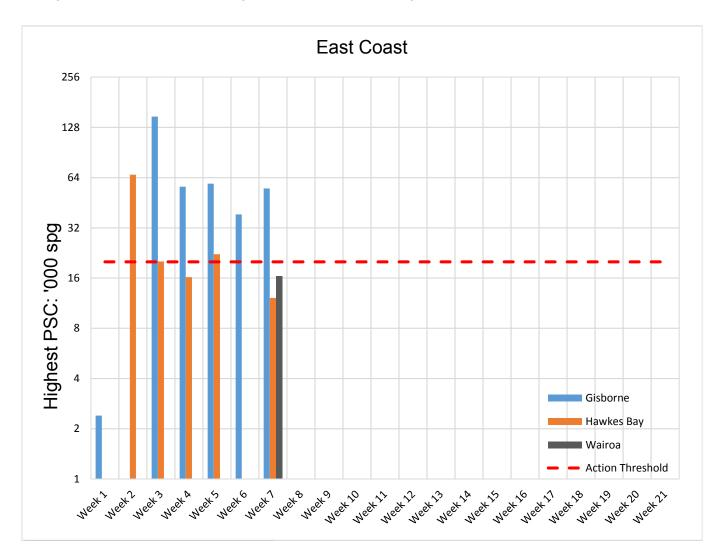






#### East Coast

When local pasture spore counts are trending upwards of 20,000 spores/g and weather conditions look favourable for sporulation, monitor your own farm's pasture spore counts week to week and implement facial eczema control and prevention strategies. Data recorded below is the highest count received in each region per week.



For the local weather forecast in your region please go to: http://www.stuff.co.nz/national/weather

Data provided by: Gisborne 9, Hawkes Bay 6, Wairoa 4







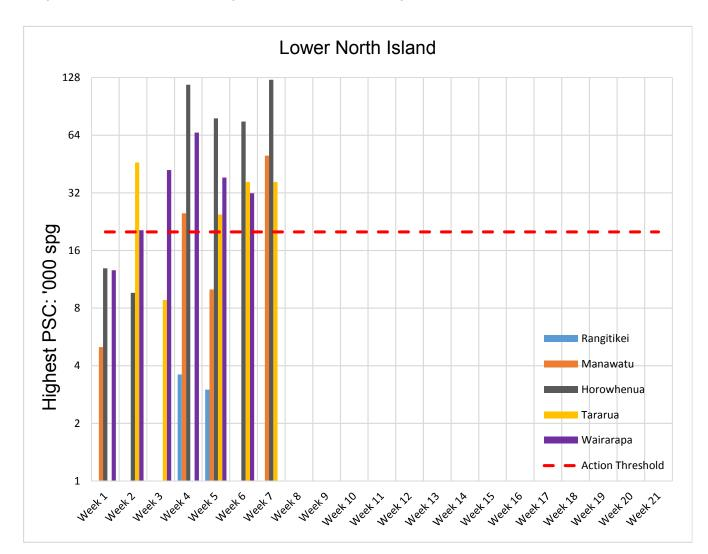






#### Lower North Island

When local pasture spore counts are trending upwards of 20,000 spores/g and weather conditions look favourable for sporulation, monitor your own farm's pasture spore counts week to week and implement facial eczema control and prevention strategies. Data recorded below is the highest count received in each region per week.



For the local weather forecast in your region please go to: http://www.stuff.co.nz/national/weather

Data provided by: Rangitikei 0; Manawatu 5, Horowhenua 5, Tararua 3, Wairarapa 1





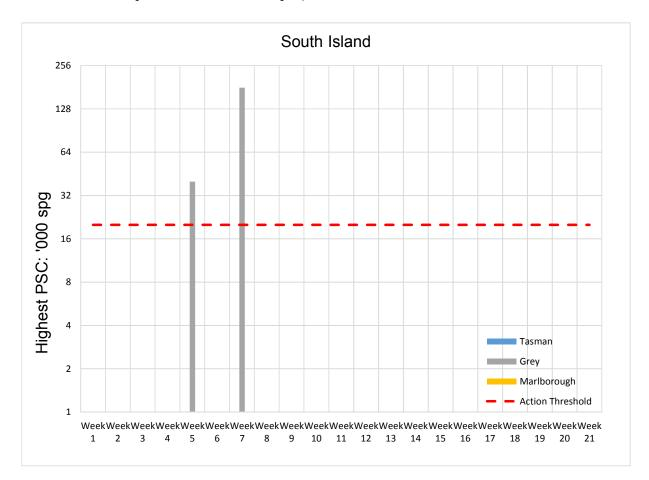






#### South Island

When local pasture spore counts are trending upwards of 20,000 spores/g and weather conditions look favourable for sporulation, monitor your own farm's pasture spore counts week to week and implement facial eczema control and prevention strategies. Data recorded below is the highest count received in each region per week.



For the local weather forecast in your region please go to: http://www.stuff.co.nz/national/weather

Data provided by: Tasman 0, Grey 8, Marlborough 0

